

Decision Support Briefing #5

As of 5:00 AM Wednesday, July 10, 2024 \rightarrow



Important Updates

No major changes made. A Flood Watch remains in \rightarrow effect from 11 AM Wednesday to 12 PM Thursday for northern New York and much of Vermont.





July 10, 2024 4:41 AM



Current Headlines



AM Wednesday to 12 PM and much of Vermont.

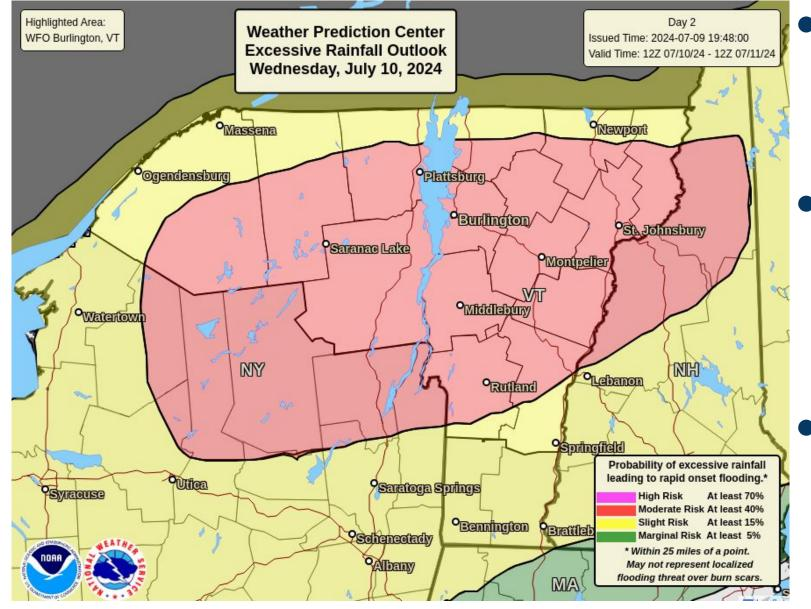


July 10, 2024 4:41 AM

A Flood Watch is in effect from 11 Thursday for northern New York



Excessive Rainfall Outlook



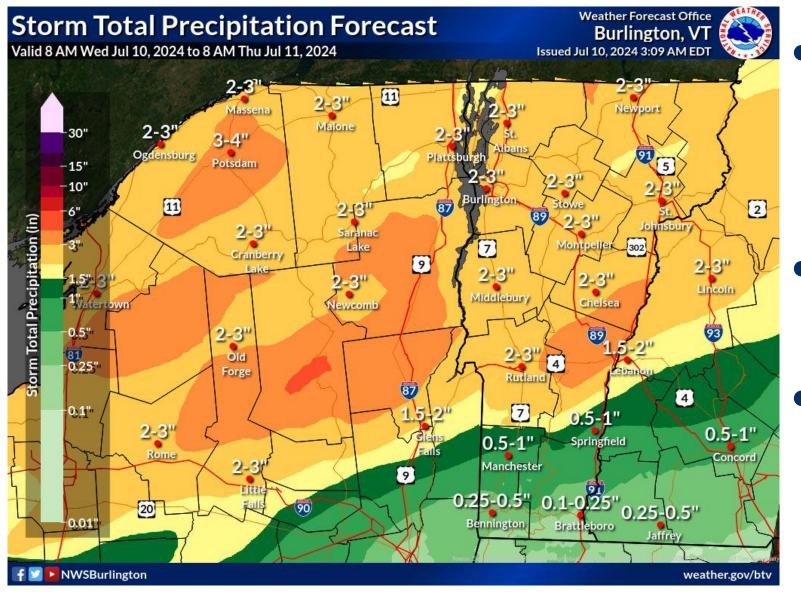
- Widespread heavy rain will fall today and tonight associated with the remnants of Beryl.
- Heavy rainfall rates combined with antecedent saturated soils and high streamflows will enhance the flooding threat in some areas.
- For most of the area, there is a 40-70% probability of excessive rainfall leading to rapid onset flooding within 25 miles of a given location.



July 10, 2024 4:41 AM



Heavy Rain Expected



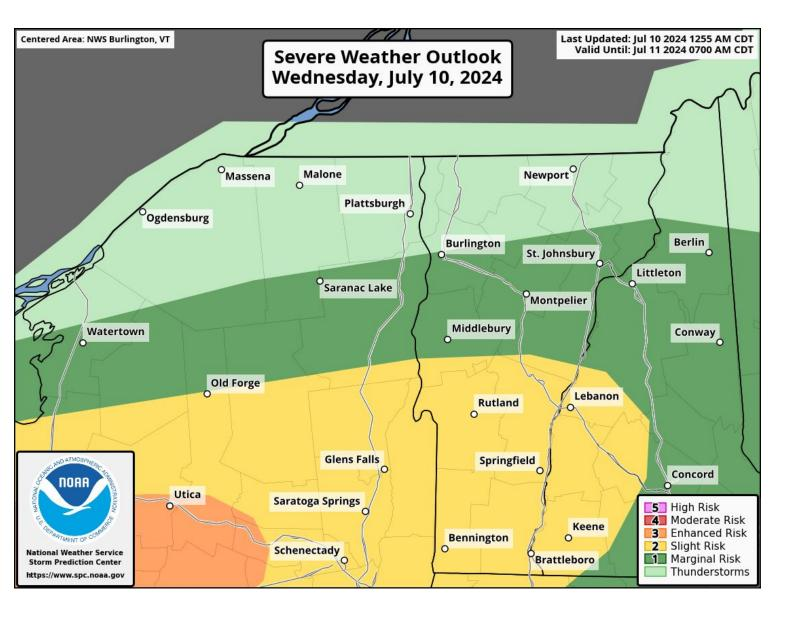
- A widespread 2-3" of rain will fall with a swath of higher rainfall amounts of 3-5" likely. This will lead to scattered to numerous flash flooding.
- Mainstem river flooding is possible Thursday as the bulk of the rain ends.
- Widespread road washouts and water entering homes/businesses are possible in areas that receive multiple rounds of heavy rain.



July 10, 2024 4:41 AM



Severe Thunderstorm Outlook



- Strong to severe storms are possible Wednesday afternoon and evening, mainly in southern Vermont.
- The main threat from strong storms will be damaging winds.

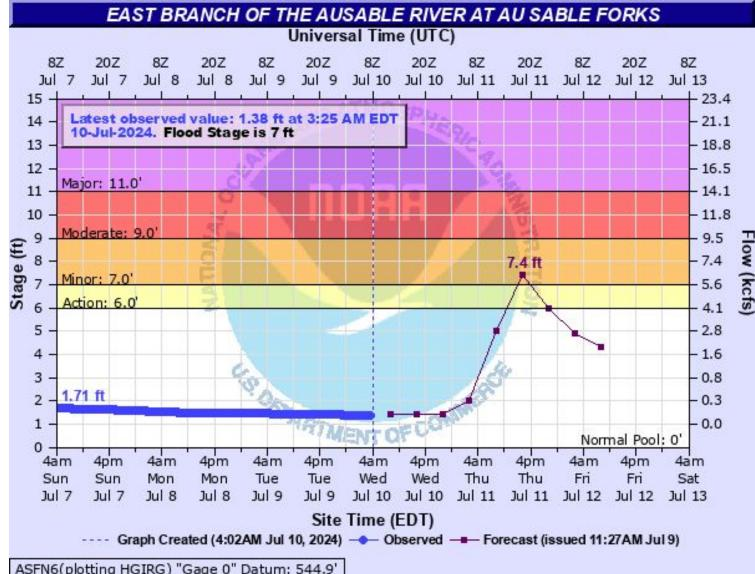


July 10, 2024 4:41 AM



Minor River Flooding

For Ausable River Basin, NY



Overview

River rises due moderate to heavy rain today and tonight is expected to cause minor river flooding in the Ausable River Basin.

TIMING	• Tonight through tom
HAZARDS & IMPACTS	• At 7 feet, minor floor begins to overflow of Route 9N near Marc interests at Alice Fa
NWS ALERTS	• Flood Watch in effect Thursday morning.
ADDITIONAL INFORMATION	• Find additional river https://water.noaa.g

ASFN6(plotting HGIRG) "Gage 0" Datum: 544.9'



July 10, 2024 4:41 AM

norrow afternoon.

oding can occur in Keene. Water onto Hulls Falls Road, Route 73, and cy Field. High water will impact alls near Keeseville.

ct from 11AM this morning through

r forecasts at gov/area/BTV



WEA Triggered Flash Flood Warnings For "Considerable" and "Catastrophic" Tagged Warnings

Wireless Emergency Alerts no longer triggered for Baseline Flash Flood Warnings

Flash Flood Warnings will trigger Wireless **Emergency Alerts only in significant instances.**

Previously all Flash Flood Warnings triggered a WEA alert.

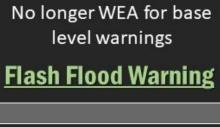
Threat level will be at the bottom of the warning for the higher impact warnings that trigger WEA:

FLASH FLOOD ... OBSERVED FLASH FLOOD DAMAGE THREAT ... CONSIDERABLE

NWS Milwaukee | weather.gov/Milwaukee | Flood Safety: weather.gov/Flood



Wireless Emergency Alert (WEA)











July 10, 2024 4:41 AM

_



- A Flood Watch is in effect for northern New York and most of Vermont from 11 AM Wednesday to 12 PM Thursday.
- Widespread heavy rain is expected today and tonight associated with the remnants of Tropical Cyclone Beryl.
- Scattered to possibly numerous areas of flash flooding are possible, and sharp rises of streams and rivers are expected this evening through Thursday morning.
- Mainstem river flooding is possible Thursday as the bulk of the rain ends.
- There is the potential for a few strong to severe storms today, mainly in southern Vermont.



July 10, 2024 4:41 AM



Contact and Next Briefing Information

For northern New York and all of Vermont



weather.gov/btv/EMBriefing

Next Briefing

- By 5:00 PM Wednesday, July 10, 2024
- Method: Email \rightarrow

Disclaimer

- Information contained in this briefing is time-sensitive \rightarrow
- Do Not Use After: 5:00 PM Wednesday, July 10, 2024 \rightarrow

Contact Information

Web

weather.gov/burlington \rightarrow

Phone

(802) 658-0150 (unlisted) \rightarrow

Email

nwsbtv.info@noaa.gov \rightarrow

Facebook

facebook.com/NWSBurlington \rightarrow

Twitter

twitter.com/NWSBurlington \rightarrow





July 10, 2024 4:41 AM